
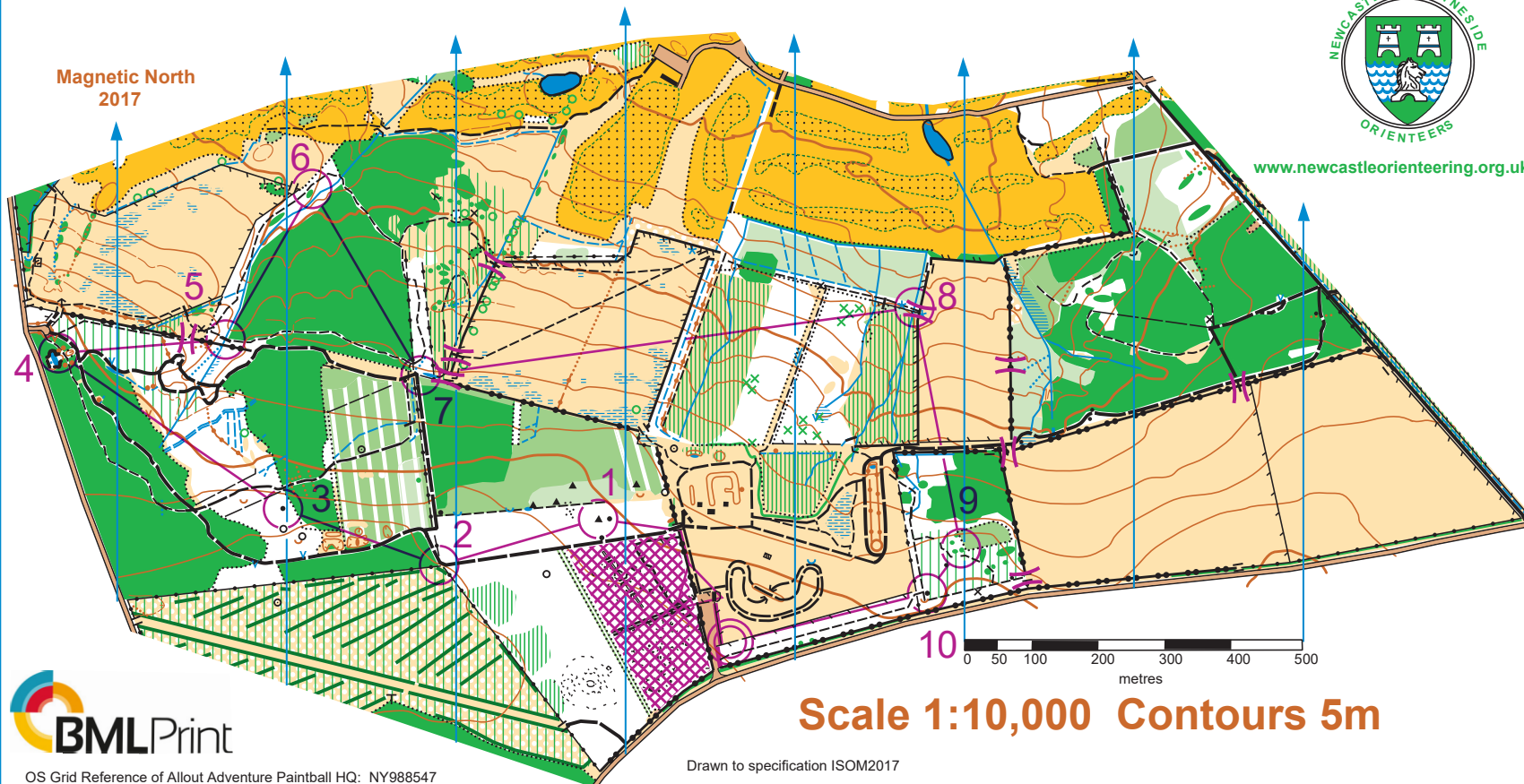


SLALEY HALL ESTATE (SW)



www.newcastleorienteering.org.uk



OS Grid Reference of Allout Adventure Paintball HQ: NY988547

British Orienteering event: 72999

Light Green

Courses close at 14:30 (2:30pm)

- Contour
- Form Line
- Earth Wall
- Low Earth Wall
- Knoll
- Gulley
- Pit
- Depression
- Lake/Pond
- River
- Stream
- Ditch
- Linear marsh
- Marsh
- Pit wet

- Minor Road
- Unpaved Road
- Track
- Path
- Small Path
- Indistinct Path
- High Fence
- Fence
- Ruined Fence
- High Wall
- Wall
- Ruined Wall
- Boulder
- Boulder Cluster
- Crag
- High Crag
- Fire Tower
- Cairn/Signpost
- Building
- Ruin
- Gate, Stile

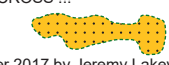
- Open
- Rough open
- Some trees
- Open, sandy
- Runable trees
- Slow run
- Walk
- Fight
- Undergrowth
- Paved area
- Settlement
- Out of Bounds

SPECIAL SYMBOLS:

- Seat
- Hide/Pile of Tyres
- Bush, Distinctive Tree
- Large Rootstock
- Water Trough

- Brashings:
 - Difficult to cross
 - Slow to cross

Golf Fairway/Green
DO NOT CROSS !!!



Survey: June to September 2015
by Adrian Barnes & Fred Miller. Updated December 2017 by Jeremy Lakey
Cartography using OCAD9 by Adrian Barnes
Copyright Newcastle and Tyneside Orienteers (2017)

Based on Ordnance Survey mapping
with the permission of the
Controller of Her Majesty's Stationery Office.
© Crown Copyright 2017 OS 100015287

Contours based on LIDAR data
© Environment Agency copyright 2017. All rights reserved

Sleafy 2018				
Light Green	3.4 km	75 m		
1 141	▲			
2 164	↗			
3 145	▲			
4 147	⌌	2m	⌌	
5 159	↘			
6 149	⊗			
7 166	→ ↗			
8 152	↘			
9 156	↘			
10 172	▲			
		300 m		